


1949 Amish Store



1949 Town Centre



2002 Amish Store



2002 Town Centre



2002 Amish Store



2002 Amish Store



2002 Bakery/Butchery



2002-Fence to the right of the store banked water, reducing creek flow



2002-After the storm



2002-Clarkson St Looking North, RTA depot right of fire truck



2002-Water to the front of Omara's Shop



2002-umbrella in front of old Post Office





2002-Nabiac St, amish shop background



1947 (approx) - Now Amish Shop

## 19th Oct 2004













19th Oct 2004








































































































































# Possibly March 2000






















5\_2\_02 Looking to rear of 9 Abbott St



5\_2\_02 Outside rear of 5 Abbott St



5\_2\_02 Receeding Water



Clarkson St bridge flooded



Cliffords home No1 Clarkson St



School bus unable to cross bridge

#### Malcolm O'Mara - Old Bank Centre



Town Creek near what was prev. Amish Store



Street in front of Old Bank Centre 19 Nabiac St



Rear of 19 & 21 Nabiac St



Looking into 21 Nabiac St



Looking east up Nabiac St from in front of 19 Nabiac St (2)



Looking across Nabiac St to Clarkson St Bridge near Nabiac Bakery

#### Malcolm O'Mara - Old Bank Centre



In front of 21 and 19 Nabiac St, looking west towards Town Ck



In front of 19 Nabiac St



Front Old Bank Centre 19 Nabiac St



#### Emma Darbin

# June 2007 floods







June 2007 floods













June 2007 floods













June 2007 floods













# June 2007 floods













June 2007 floods













## June 2007 floods





# Jim McGovern-Lot 1 Nixon Place survey #34



#### Griffo's Meats





Photo in 2000

Photo 8.3.00





Photo 7am 8.3.00

Photo 3 8.3.00

#### Fred Barber Jan-Feb 2002 Floods





